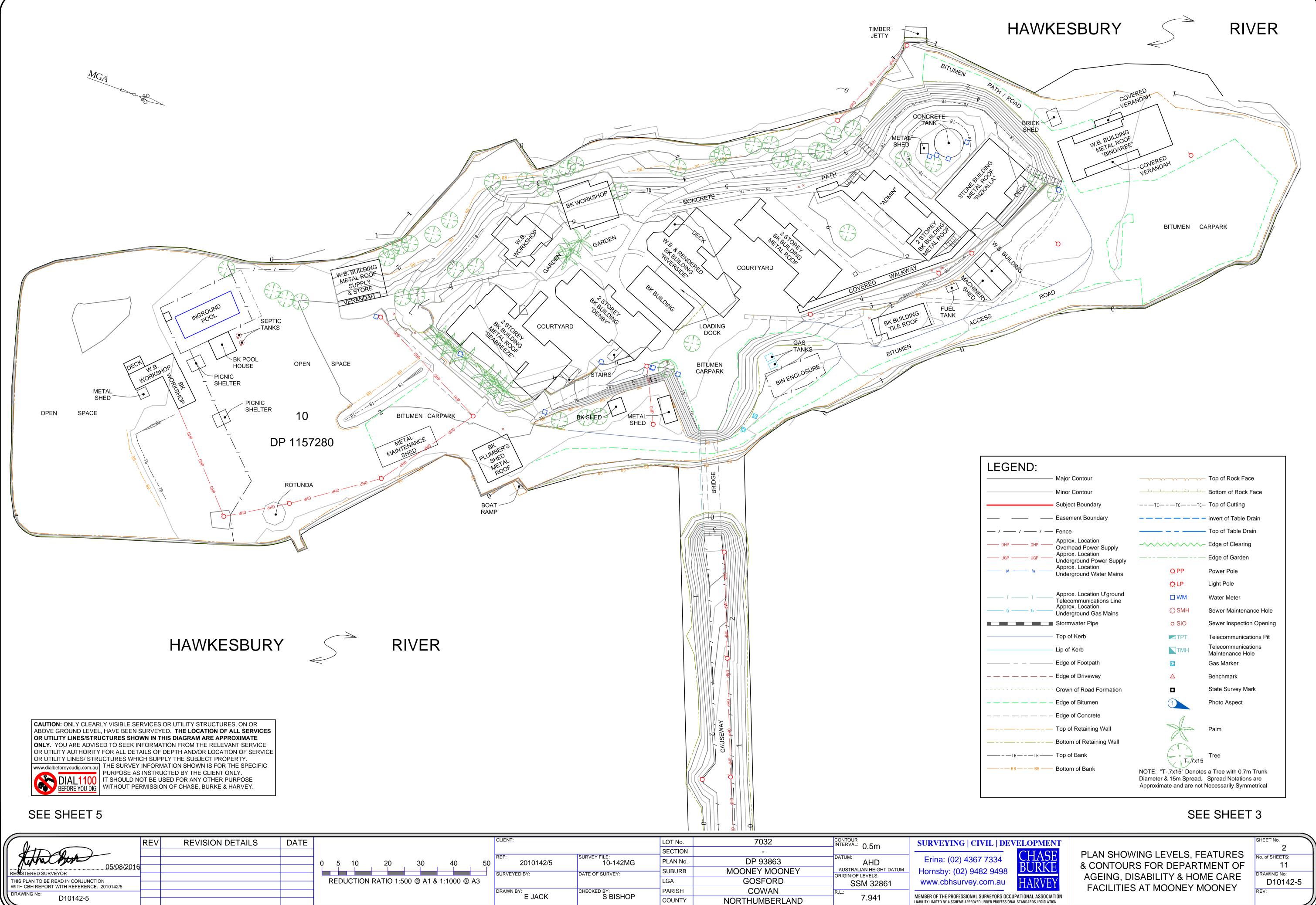


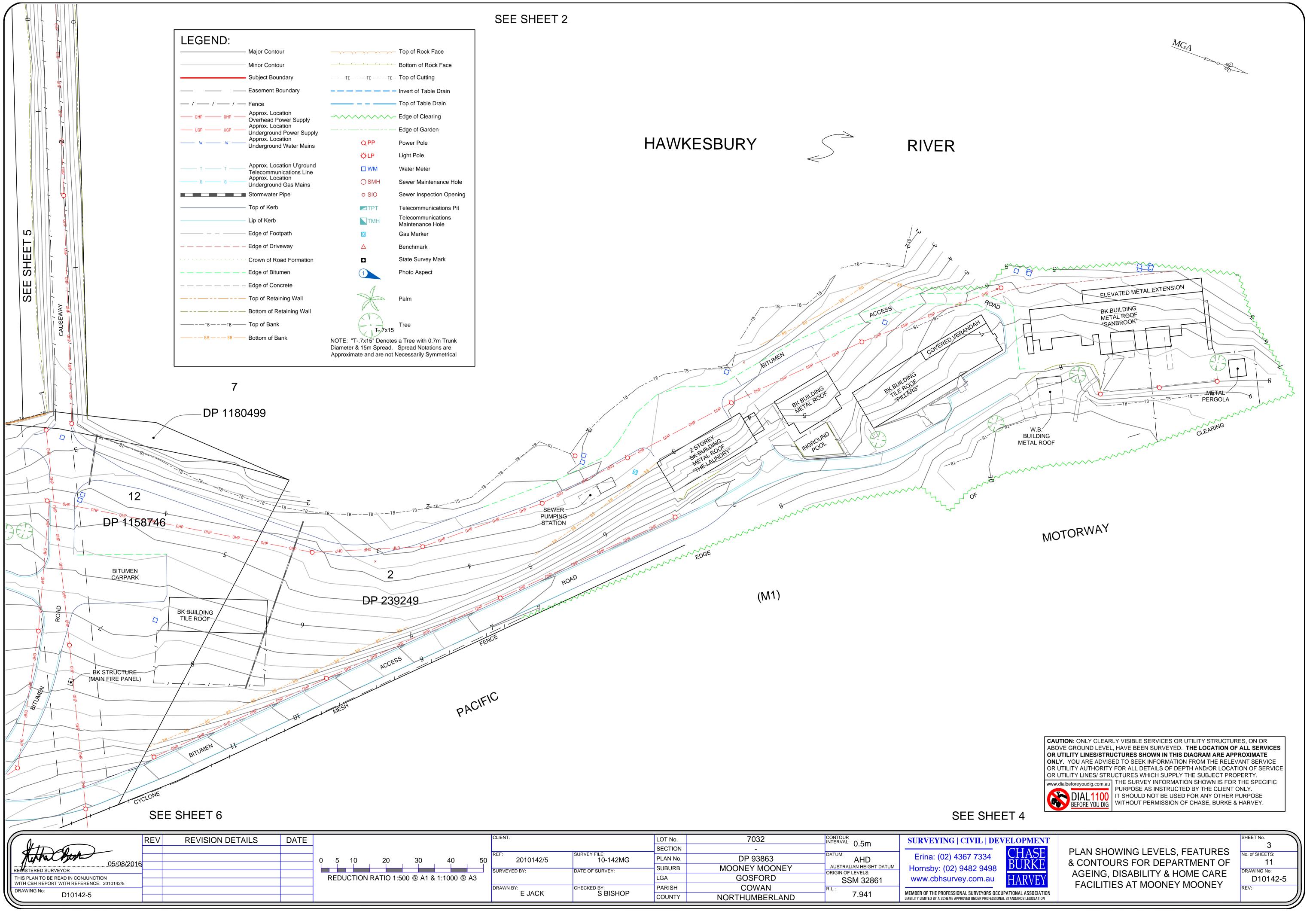
	CLIENT:		LOT No.	7032	INTERVAL: 0.5m	SURVEYING CIVIL DEVI
			SECTION	-		· · · · ·
0	REF: 2010142/5	SURVEY FILE: 10-142MG	PLAN No.	DP 93863		Erina: (02) 4367 7334
	SURVEYED BY:	DATE OF SURVEY:	SUBURB	MOONEY MOONEY	AUSTRALIAN HEIGHT DATUM ORIGIN OF LEVELS:	Hornsby: (02) 9482 9498
			LGA	GOSFORD	SSM 32861	www.cbhsurvey.com.au
		CHECKED BY:	PARISH	COWAN	R.L.:	
	E JACK	S BISHOP	COUNTY	NORTHUMBERLAND	7.941	MEMBER OF THE PROFESSIONAL SURVEYORS OCCUPA LIABILITY LIMITED BY A SCHEME APPROVED UNDER PROFESSIONAL S



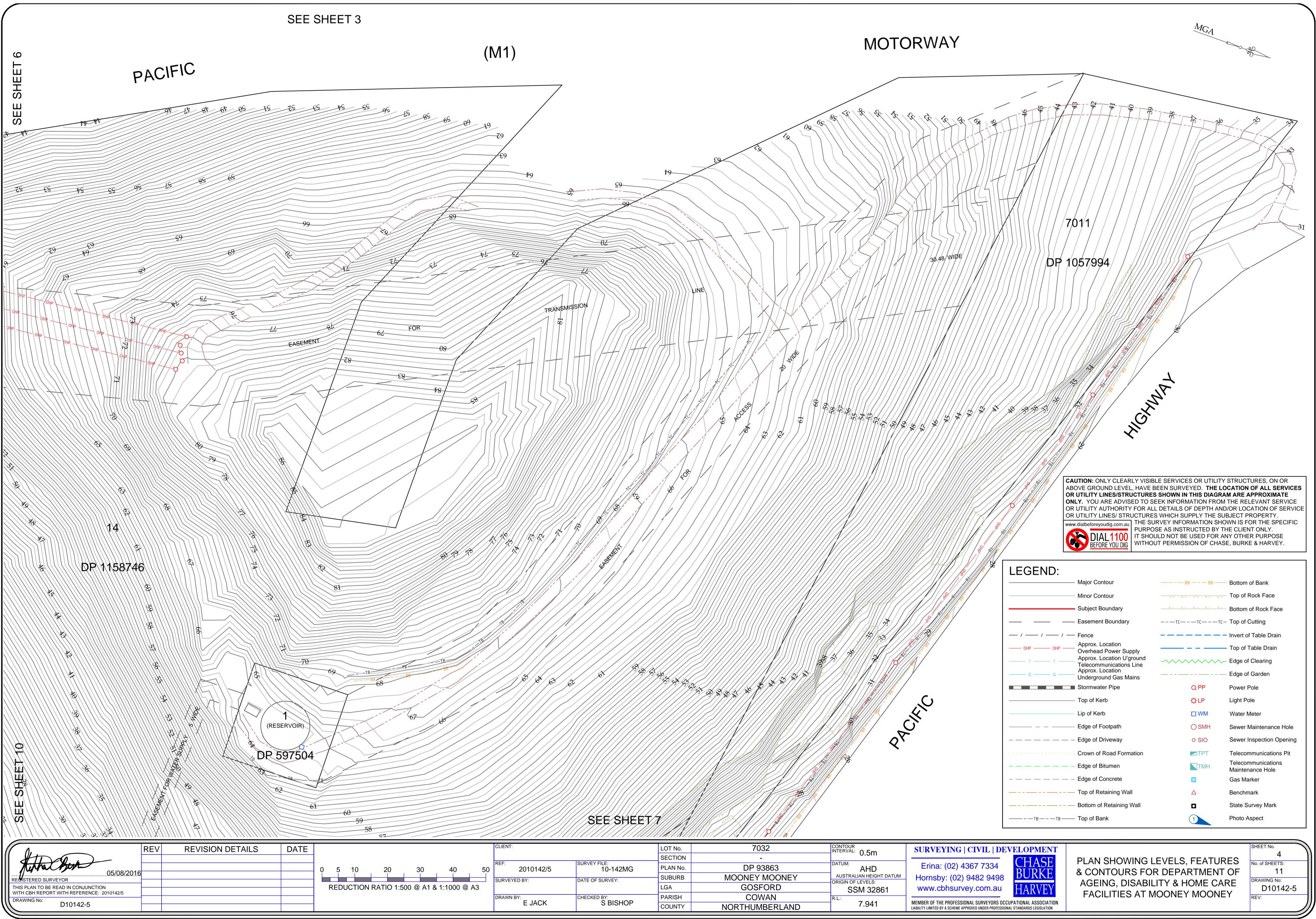
CLIENT:		LOT No.	7032	INTERVAL: 0.5m	SURVEYING CIVIL DEV	
			SECTION	-		
REF: 201014		VEY FILE: 10-142MG	PLAN No.	DP 93863		Erina: (02) 4367 7334
SURVEYED BY:	DAT	E OF SURVEY:	SUBURB	MOONEY MOONEY	AUSTRALIAN HEIGHT DATUM ORIGIN OF LEVELS:	Hornsby: (02) 9482 9498
			LGA	GOSFORD	SSM 32861	www.cbhsurvey.com.au
DRAWN BY:		CHECKED BY:	PARISH	COWAN	R.L.:	
E JAC	JK	S BISHOP	COUNTY	NORTHUMBERLAND	7.941	MEMBER OF THE PROFESSIONAL SURVEYORS OCCUP LIABILITY LIMITED BY A SCHEME APPROVED UNDER PROFESSIONAL

NI		
Ν	1)	-
		•

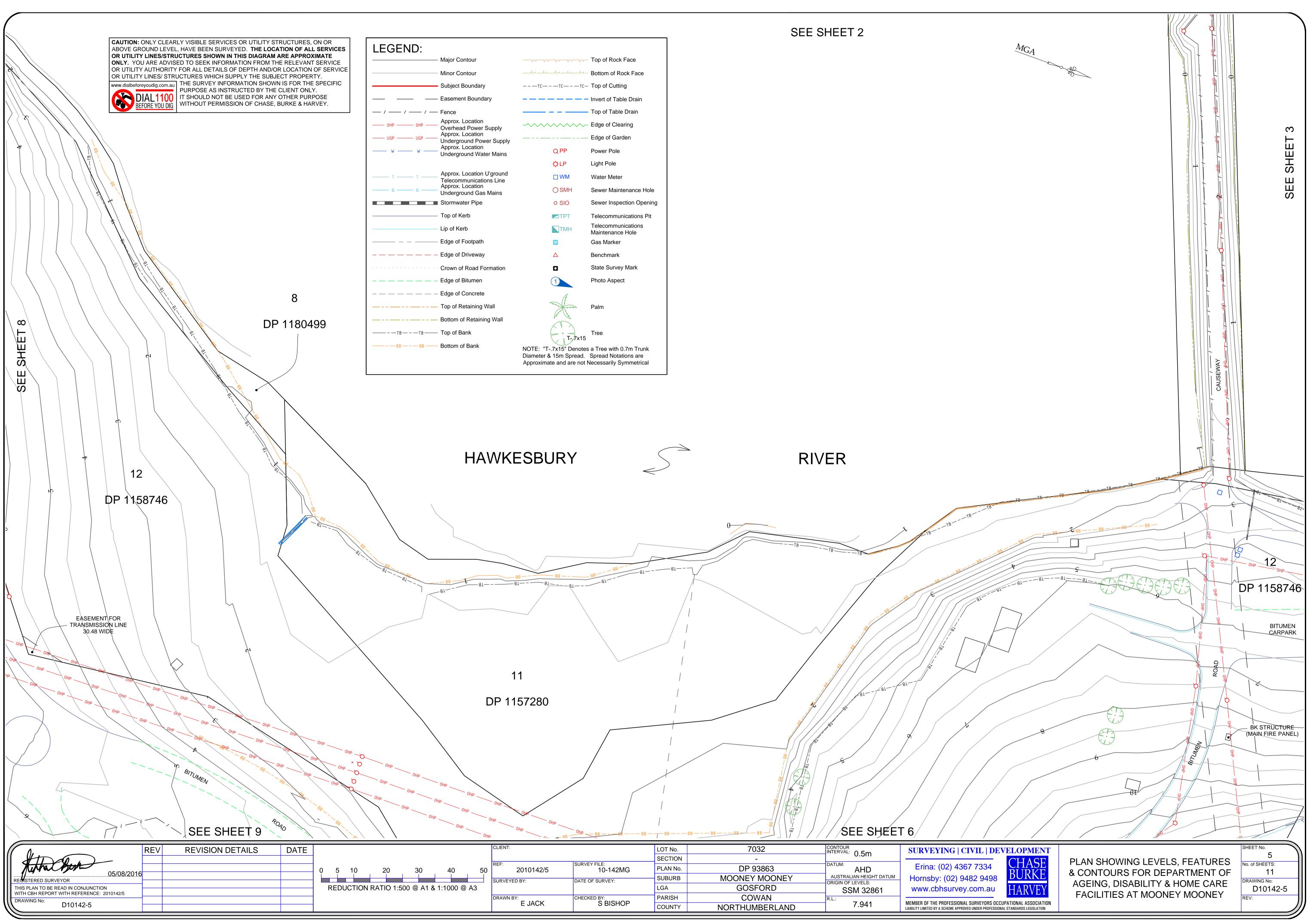
ND:	•		- /
——— Major	Contour		Top of Rock Face
Minor	Contour	{	Bottom of Rock Face
Subje	ect Boundary		Top of Cutting
— — Easer	ment Boundary		Invert of Table Drain
/ / Fence	e		Top of Table Drain
Overh	ox. Location nead Power Supply		Edge of Clearing
	ox. Location rground Power Supply		Edge of Garden
Appro	ox. Location rground Water Mains	QPP	Power Pole
	-	ф LP	Light Pole
	ox. Location U'ground		Water Meter
	ox. Location rground Gas Mains	⊖ SMH	Sewer Maintenance Hole
Storm	-	o SIO	Sewer Inspection Opening
——— Тор о	of Kerb	TPT	Telecommunications Pit
Lip of	Kerb	ТМН	Telecommunications Maintenance Hole
Edge	of Footpath	G	Gas Marker
— — — — Edge	of Driveway	\bigtriangleup	Benchmark
Crowi	n of Road Formation	۵	State Survey Mark
— — — – Edge	of Bitumen		Photo Aspect
— — — – Edge	of Concrete	A	
——— – — Тор о	of Retaining Wall	Kan	Palm
Bottor	m of Retaining Wall		
тв Тор о	of Bank	T-77x15	Tree
BB Bottor	m of Bank	NOTE: "T7x15" Denotes Diameter & 15m Spread. Approximate and are not N	Spread Notations are



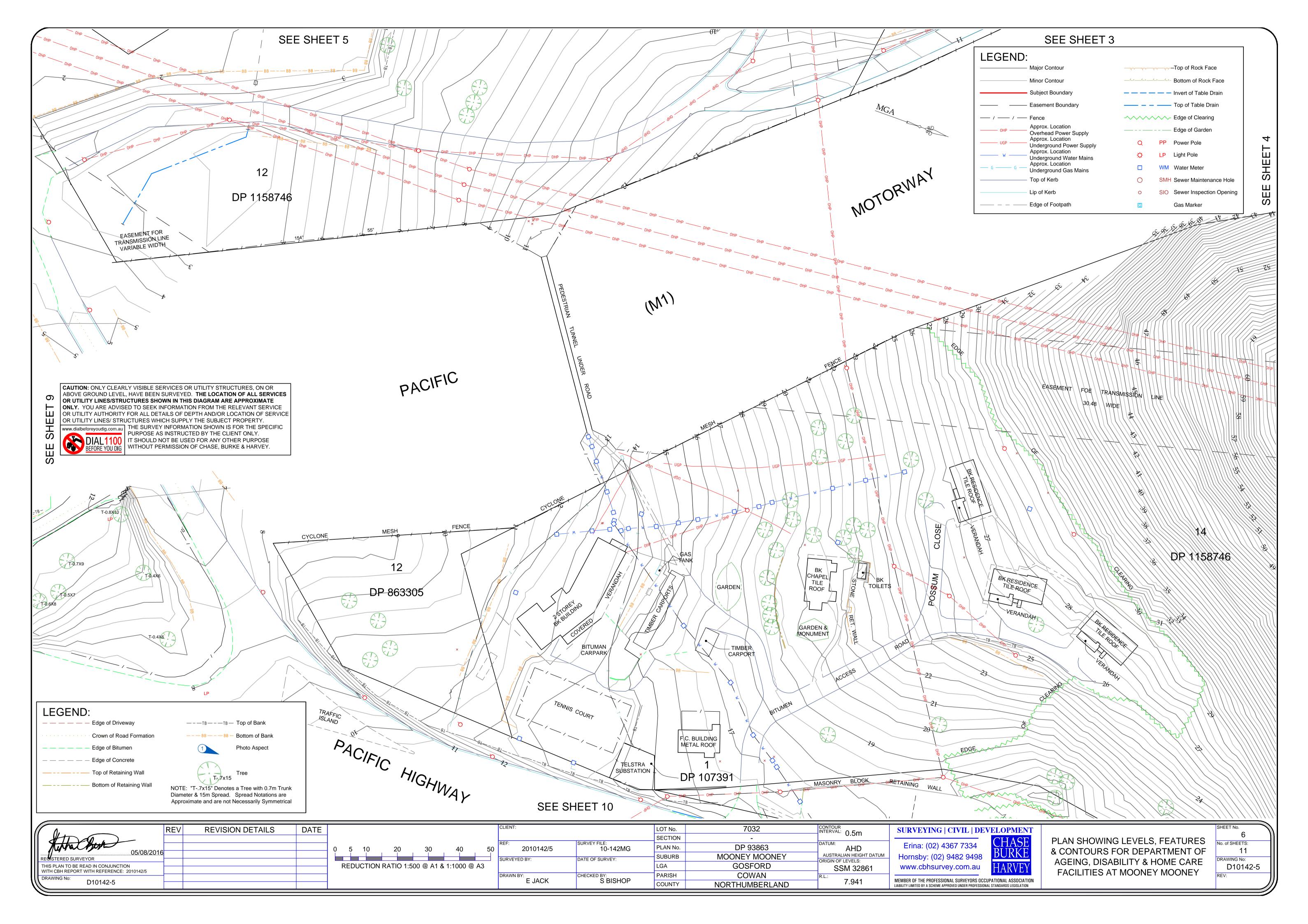
	CLIENT:		LOT No.	7032	CONTOUR INTERVAL: 0.5m	SURVEYING CIVIL DEV
			SECTION	-		<u> </u>
)	REF: 2010142/5	SURVEY FILE: 10-142MG	PLAN No.	DP 93863		Erina: (02) 4367 7334
	SURVEYED BY:	DATE OF SURVEY:	SUBURB	MOONEY MOONEY	AUSTRALIAN HEIGHT DATUM ORIGIN OF LEVELS:	Hornsby: (02) 9482 9498
			LGA	GOSFORD	SSM 32861	www.cbhsurvey.com.au
	DRAWN BY:	CHECKED BY:	PARISH	COWAN	R.L.:	
	E JACK	S BISHOP	COUNTY	NORTHUMBERLAND	7.941	MEMBER OF THE PROFESSIONAL SURVEYORS OCCUP LIABILITY LIMITED BY A SCHEME APPROVED UNDER PROFESSIONAL

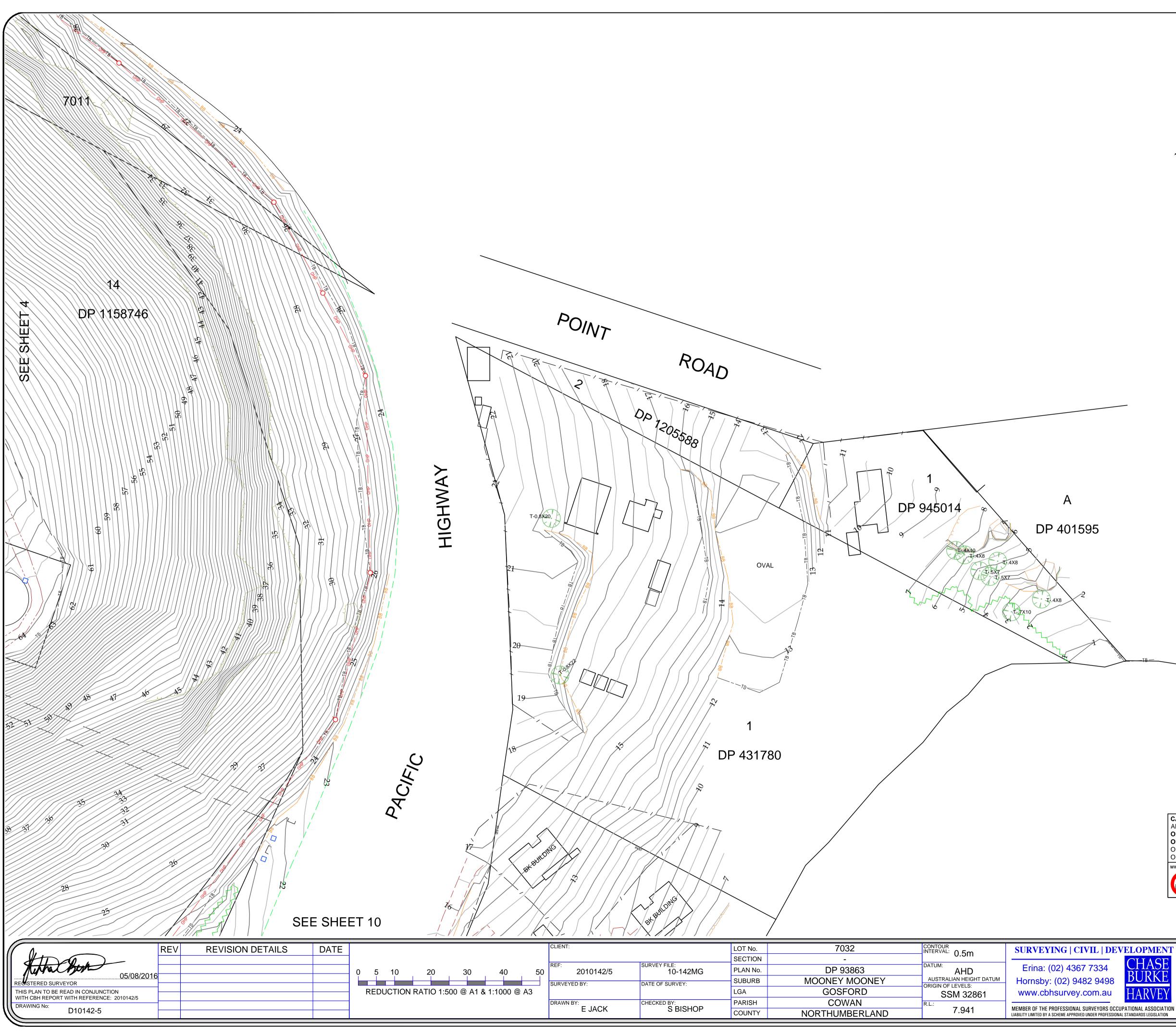


		LOT NO.	7032	INTERVAL: 0.5m	SURVEYING CIVIL DEV
		SECTION	-		
REF: 2010142/5	SURVEY FILE: 10-142MG	PLAN No.	DP 93863	DATUM: AHD	Erina: (02) 4367 7334
SURVEYED BY:	DATE OF SURVEY:	SUBURB	MOONEY MOONEY	AUSTRALIAN HEIGHT DATUM ORIGIN OF LEVELS:	Hornsby: (02) 9482 9498
		LGA	GOSFORD	SSM 32861	www.cbhsurvey.com.au
DRAWN BY:	CHECKED BY:	PARISH	COWAN	R.L.:	
E JACK	S BISHOP	COUNTY	NORTHUMBERLAND	7.941	MEMBER OF THE PROFESSIONAL SURVEYORS OCCUP LIABILITY LIMITED BY A SCHEME APPROVED UNDER PROFESSIONAL



CLIENT:			LOT No.	7032	CONTOUR INTERVAL: 0.5m	SURVEYING CIVIL DEV
			SECTION	-		
ĸ	EF: 2010142/5	SURVEY FILE: 10-142MG	PLAN No.	DP 93863		Erina: (02) 4367 7334
s	URVEYED BY:	DATE OF SURVEY:	SUBURB	MOONEY MOONEY	AUSTRALIAN HEIGHT DATUM ORIGIN OF LEVELS:	Hornsby: (02) 9482 9498
			LGA	GOSFORD	SSM 32861	www.cbhsurvey.com.au
		CHECKED BY:	PARISH	COWAN	R.L.:	
	E JACK	S BISHOP	COUNTY	NORTHUMBERLAND	7.941	MEMBER OF THE PROFESSIONAL SURVEYORS OCCU Liability limited by a scheme approved under professiona





LEGEND:	Major Contour			
	Minor Contour			
	 Subject Boundary 			
	Easement Boundary			
/ / /				
OHP OHP UGP UGP W W	Approx. Location Overhead Power Supply Approx. Location Underground Power Supply Approx. Location Underground Water Mains			
т — т — т — G — G —	Approx. Location U'ground Telecommunications Line Approx. Location Underground Gas Mains Stormwater Pipe			
	Lip of Kerb			
	Edge of Footpath			
	Edge of Driveway			
	Crown of Road Formation			
	Edge of Bitumen			
	-			
	Bottom of Retaining Wall			
TBTB	·			
BB BB				
AAAAAA				
— — — TC— — — TC— — — TC—				
	Invert of Table Drain			
	Top of Table Drain			
	Edge of Clearing			
	Edge of Garden			
Q PP	Power Pole			
ÖLP	Light Pole			
□ WM	Water Meter			
⊖ SMH	Sewer Maintenance Hole			
O SIO	Sewer Inspection Opening			
■TPT TMH	Telecommunications Pit Telecommunications Maintenance Hole			
G	Gas Marker			
Δ	Benchmark			
	State Survey Mark			
	Photo Aspect			
	Palm			
T-7x15 NOTE: "T7x15" Denotes a Tree with 0.7m Trunk Diameter & 15m Spread. Spread Notations are				
Approximate and are not I	Necessarily Symmetrical			

CAUTION: ONLY CLEARLY VISIBLE SERVICES OR UTILITY STRUCTURES, ON OR ABOVE GROUND LEVEL, HAVE BEEN SURVEYED. THE LOCATION OF ALL SERVICES OR UTILITY LINES/STRUCTURES SHOWN IN THIS DIAGRAM ARE APPROXIMATE ONLY. YOU ARE ADVISED TO SEEK INFORMATION FROM THE RELEVANT SERVICE OR UTILITY AUTHORITY FOR ALL DETAILS OF DEPTH AND/OR LOCATION OF SERVICE OR UTILITY LINES/ STRUCTURES WHICH SUPPLY THE SUBJECT PROPERTY. Www.dialbeforeyoudig.com.au DIAL1100 BEFORE YOU DIG DIAL1100 WITHOUT PERMISSION OF CHASE, BURKE & HARVEY.

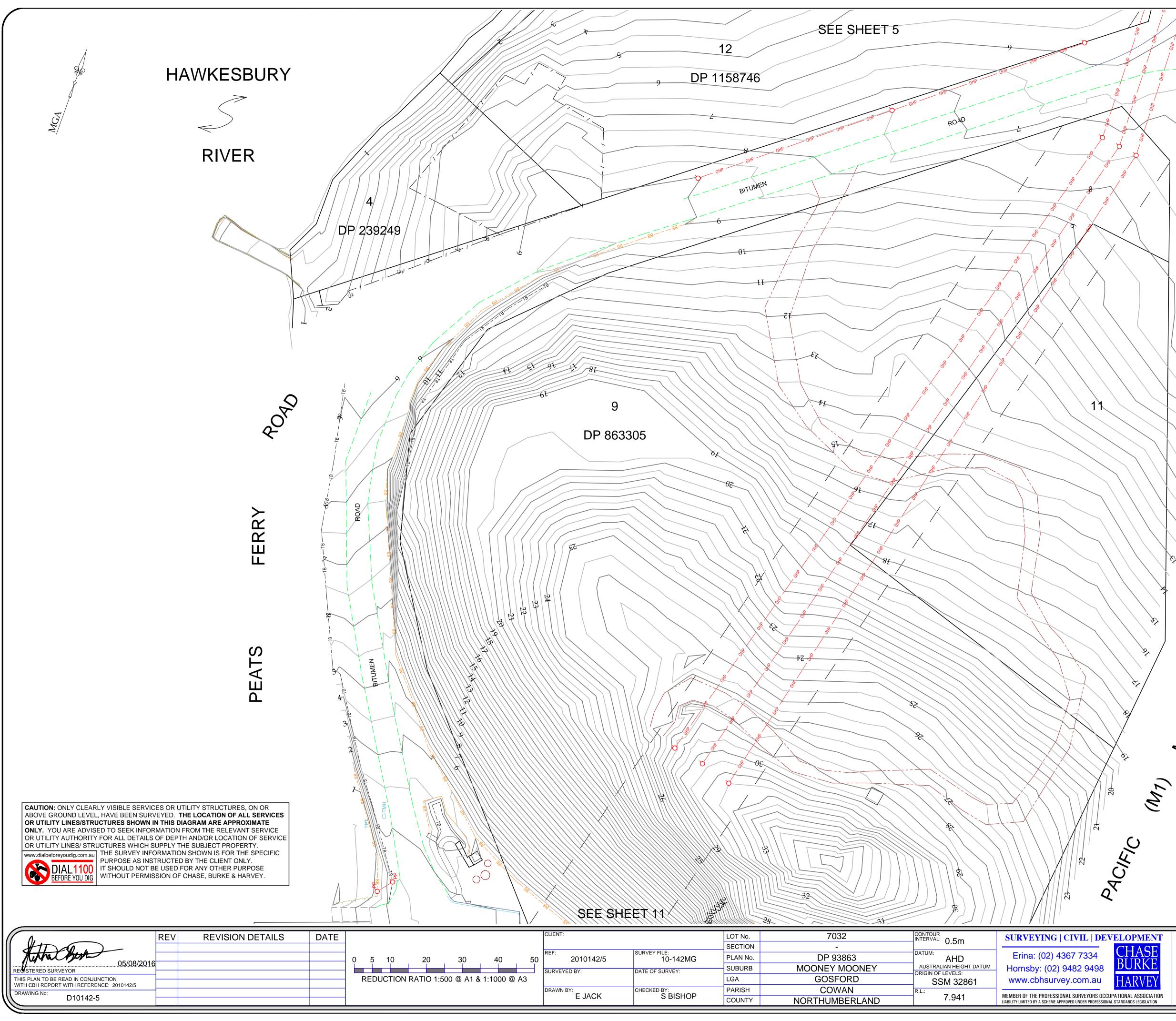
PLAN SHOWING LEVELS, FEATURES & CONTOURS FOR DEPARTMENT OF AGEING, DISABILITY & HOME CARE FACILITIES AT MOONEY MOONEY SHEET No. 7 No. of SHEETS:

DRAWING No:

REV:

11

D10142-5



T	CLIENT:		LOT No. SECTION	7032	INTERVAL: 0.5m	SURVEYING CIVIL DEVI
	REF: 2010142/5	SURVEY FILE: 10-142MG	PLAN No.	DP 93863		Erina: (02) 4367 7334
	SURVEYED BY:	DATE OF SURVEY:	SUBURB	MOONEY MOONEY	AUSTRALIAN HEIGHT DATUM ORIGIN OF LEVELS:	Hornsby: (02) 9482 9498
			LGA	GOSFORD	SSM 32861	www.cbhsurvey.com.au
	DRAWN BY:	CHECKED BY:	PARISH	COWAN	R.L.:	
	E JACK	S BISHOP	COUNTY	NORTHUMBERLAND	7.941	MEMBER OF THE PROFESSIONAL SURVEYORS OCCUPA LIABILITY LIMITED BY A SCHEME APPROVED UNDER PROFESSIONAL S

LEGEND:	
	- Major Contour
	Minor Contour
	 Subject Boundary
	- Easement Boundary
/ / /	
OHP OHP	Approx. Location Overhead Power Supply
UGP UGP	Approx. Location Underground Power Supply
w w	Approx. Location Underground Water Mains
	_
T T	Approx. Location U'ground Telecommunications Line
G G	Approx. Location Underground Gas Mains
	J. J
	- Top of Kerb
	Lip of Kerb
	- Edge of Footpath
	- Edge of Driveway
	Crown of Road Formation
	- Edge of Bitumen
	- Edge of Concrete
	- Top of Retaining Wall
	- Bottom of Retaining Wall
——————————————————————————————————————	- Top of Bank
——————————————————————————————————————	- Bottom of Bank
<u> </u>	Top of Rock Face
A_»A_»A_»A_»A_»	Bottom of Rock Face
— — — TC — — — TC — — — TC —	- Top of Cutting
	Invert of Table Drain
	- Top of Table Drain
	- Edge of Clearing
	- Edge of Garden
Q PP	Power Pole
∯LP	Light Pole
□ WM	Water Meter
⊖SMH	Sewer Maintenance Hole
O SIO	Sewer Inspection Opening
TPT	Telecommunications Pit
ТМН	Telecommunications Maintenance Hole
G	Gas Marker
Δ	Benchmark
D	State Survey Mark
1	Photo Aspect

σ

SEE SHEET

 $\boldsymbol{\lambda}$ MOTORNA)

> PLAN SHOWING LEVELS, FEATURES & CONTOURS FOR DEPARTMENT OF AGEING, DISABILITY & HOME CARE FACILITIES AT MOONEY MOONEY

SHEET No. 8 No. of SHEETS: 11 DRAWING No: D10142-5 REV